



## Sight Lines · OVERALL





EXHIBIT 1 Route 60, at the I-64 ramps, looking southwest





EXHIBIT 2 Route 60, between Rt. 199 and McLaws Circle, looking southeast





EXHIBIT 3 Route 199, at the Route 60 overpass, looking southeast






EXHIBIT 4 Kingsmill Tennis Courts, looking northeast





EXHIBIT 5 Wareham's Pond Road & Harrops Glen, looking northeast





EXHIBIT 6 Captaine Graves, looking north





EXHIBIT 7 Roffinghams Way, looking north





EXHIBIT 8 River Bluffs, looking north





EXHIBIT 9 George Sandys & Wareham's Pond Road, looking north





EXHIBIT 10 Rivers Edge & Green's Way, looking north





EXHIBIT 11 Woods Course, looking west






EXHIBIT 12 Route 60 at Busch Gardens Connector, looking south





EXHIBIT 13 Parkside Resort along Route 143, looking south





EXHIBIT 14 Route 143, looking southeast






EXHIBIT 15 Route 143, northwest of Rt. 199, looking southeast






EXHIBIT 16 College Creek Beach, looking east